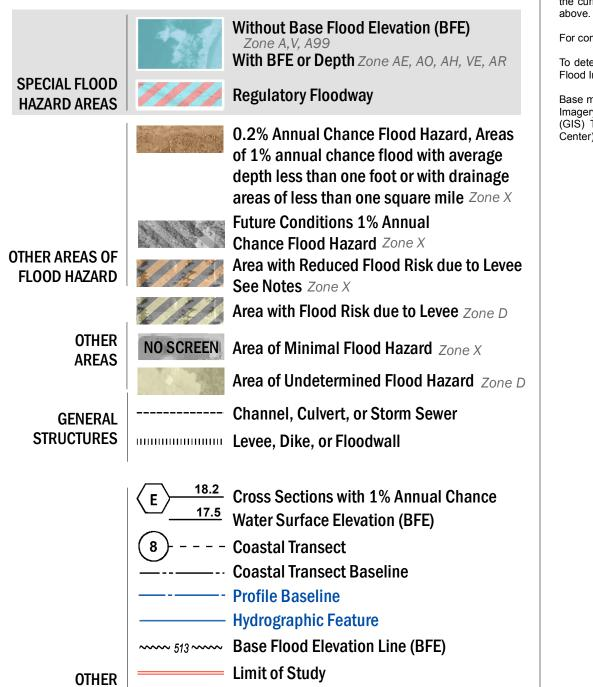


## **FLOOD HAZARD INFORMATION**

## SEE FIS REPORT FOR DETAILED LEGEND AND INDEX MAP FOR FIRM PANEL LAYOUT THE INFORMATION DEPICTED ON THIS MAP AND SUPPORTING DOCUMENTATION ARE ALSO AVAILABLE IN DIGITAL FORMAT AT HTTPS://MSC.FEMA.GOV



Jurisdiction Boundary

FEATURES

## **NOTES TO USERS**


For information and questions about this Flood Insurance Rate Map (FIRM), available products associated with For information and questions about this Flood Insurance Rate Map (FIRM), available products associated with this FIRM, including historic versions, the current map date for each FIRM panel, how to order products, or the National Flood Insurance Program (NFIP) in general, please call the FEMA Map Information eXchange at 1-877-FEMA-MAP (1-877-336-2627) or visit the FEMA Flood Map Service Center website at https://msc.fema.gov. Available products may include previously issued Letters of Map Change, a Flood Insurance Study (FIS) Report, and/or digital versions of this map. Many of these products can be ordered or obtained directly from the website.

Communities annexing land on adjacent FIRM panels must obtain a current copy of the adjacent panel as well as the current FIRM Index. These may be ordered directly from the Flood Map Service Center at the number listed

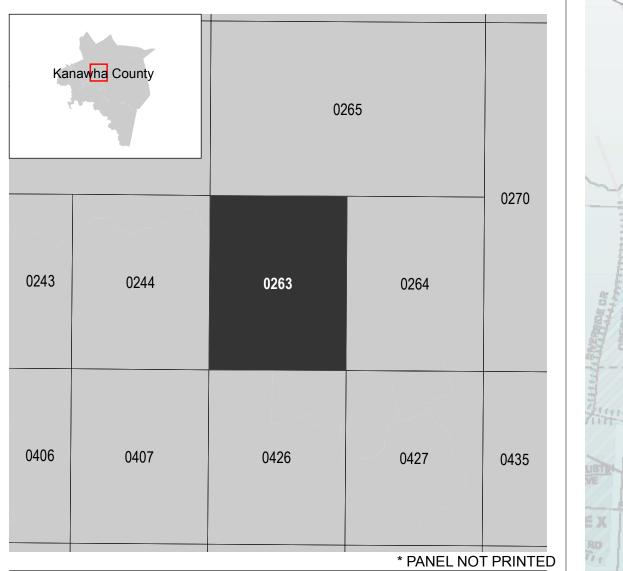
For community and countywide map dates refer to the Flood Insurance Study report for this jurisdiction.

To determine if flood insurance is available in this community, contact your Insurance agent or call the National Flood Insurance Program at 1-800-638-6620.

Base map information shown on the FIRM was derived from U.S. Department of Agriculture's National Agriculture Imagery Program orthoimagery (dated 2016 and downloaded from West Virginia Geographic Information System (GIS) Technical Center) and National Flood Hazard Layer database (downloaded from FEMA Map Service Center).







1:6,000

2,000

Meters

500

Feet

## NATIONAL FLOOD INSURANCE PROGRAM

SUFFIX

F

F

FLOOD INSURANCE RATE MAP

