
WV LEGISLATIVE REGULATION TITLE 189 SERIES 2009

Disclaimer:

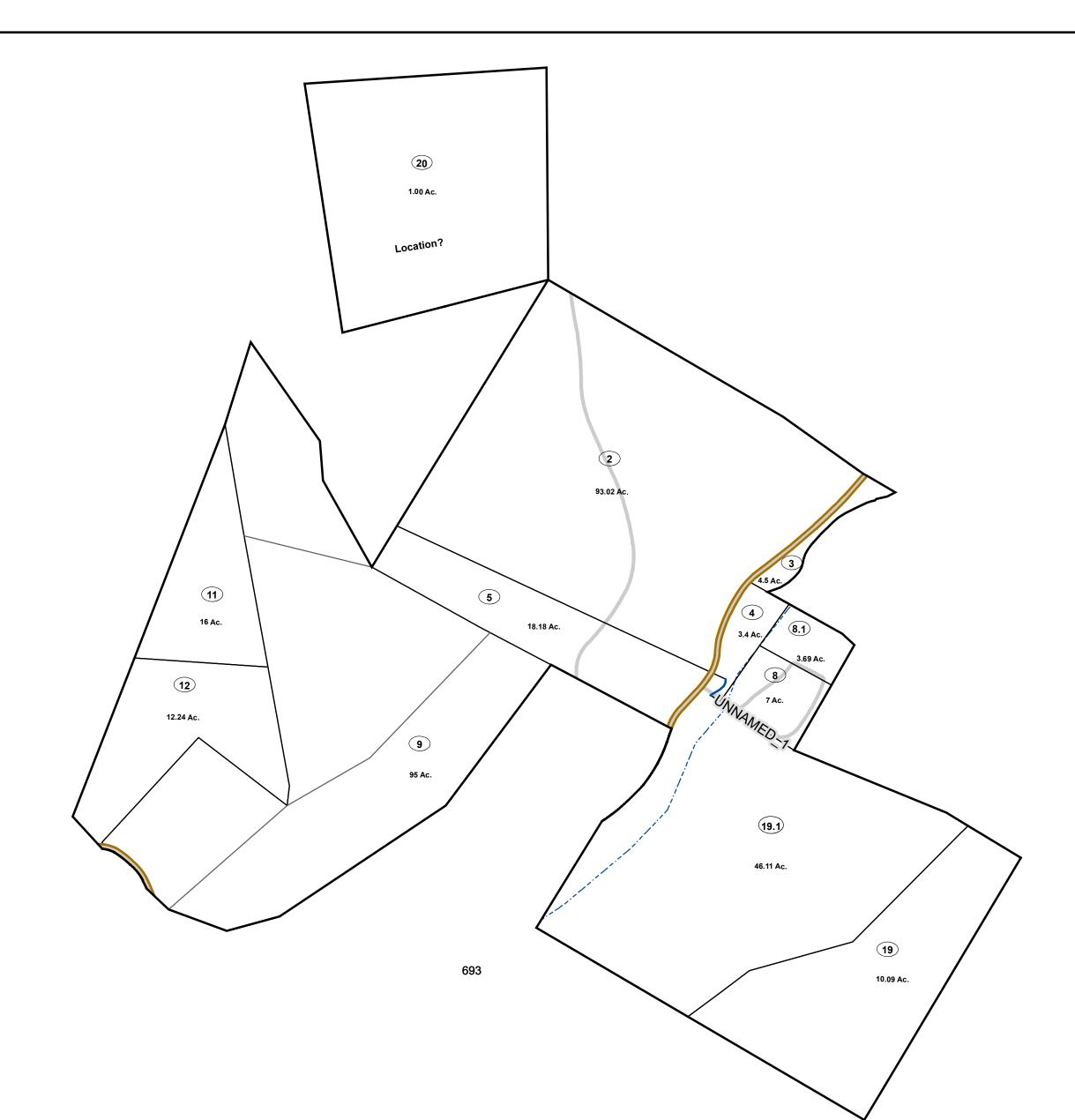
This tax map was compiled for puposes of taxation from available record evidence and has not been field verified. This map is not a valid survey plat and the data on this map does not imply any official status to such data. The State of West Vrginia and county assessor's office assume no liability that might result from the use of this map.

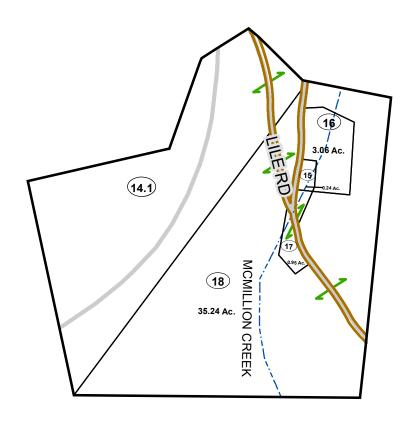
Restrictions:

All finished tax maps created under the provisions of legislation are the property of the county assessors who created them and the reproduction, copying, distribution, sale, or lease of such tax maps or copies thereof without the written permission of the respective county assessors is prohibited by law.



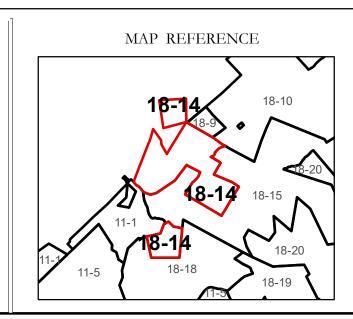
Legend		
Corporation line		River
District line		Deed lot number (25)
County line		Parcel or index number (999.9)
State line		Parcel acreage 5.23 Ac
Property Line		1 aleel actempe (),2) /4i
Right of Way		
Railroad		
Lot line		
Road Centerline		





Revisions

Revised 01/10/2018 By Greenbrier County GIS Office



GREENBRIER COUNTY - WEST VIRGINIA

Office of Assessor

For Tax Purposes Only

Williamsburg

Map: 18-14

Date: 1/8/2019

SCALE: 1 inch = 500 feet