FOR TAX PURPOSES ONLY

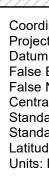
Prepared By: Glen D. "Houn' Dog" Adkins Logan County, WV Tax Assessor All finished tax maps created by provision of West Virginia law and are the property of the county assessors who created them. The reproduction, copying, distribution, sale or lease of such maps or copies thereof without the written permission of the respective county assessor is prohibited by law

Property Line ——— Original Lot Line ------Road Right of Way \_\_\_\_\_ Lot Number Corporation Line ----- Parcel Number District Line County Line Easement \_ \_ \_ \_ .

119 5

Legen \_\_\_\_ Water ----- Railroad

(15) (99) 

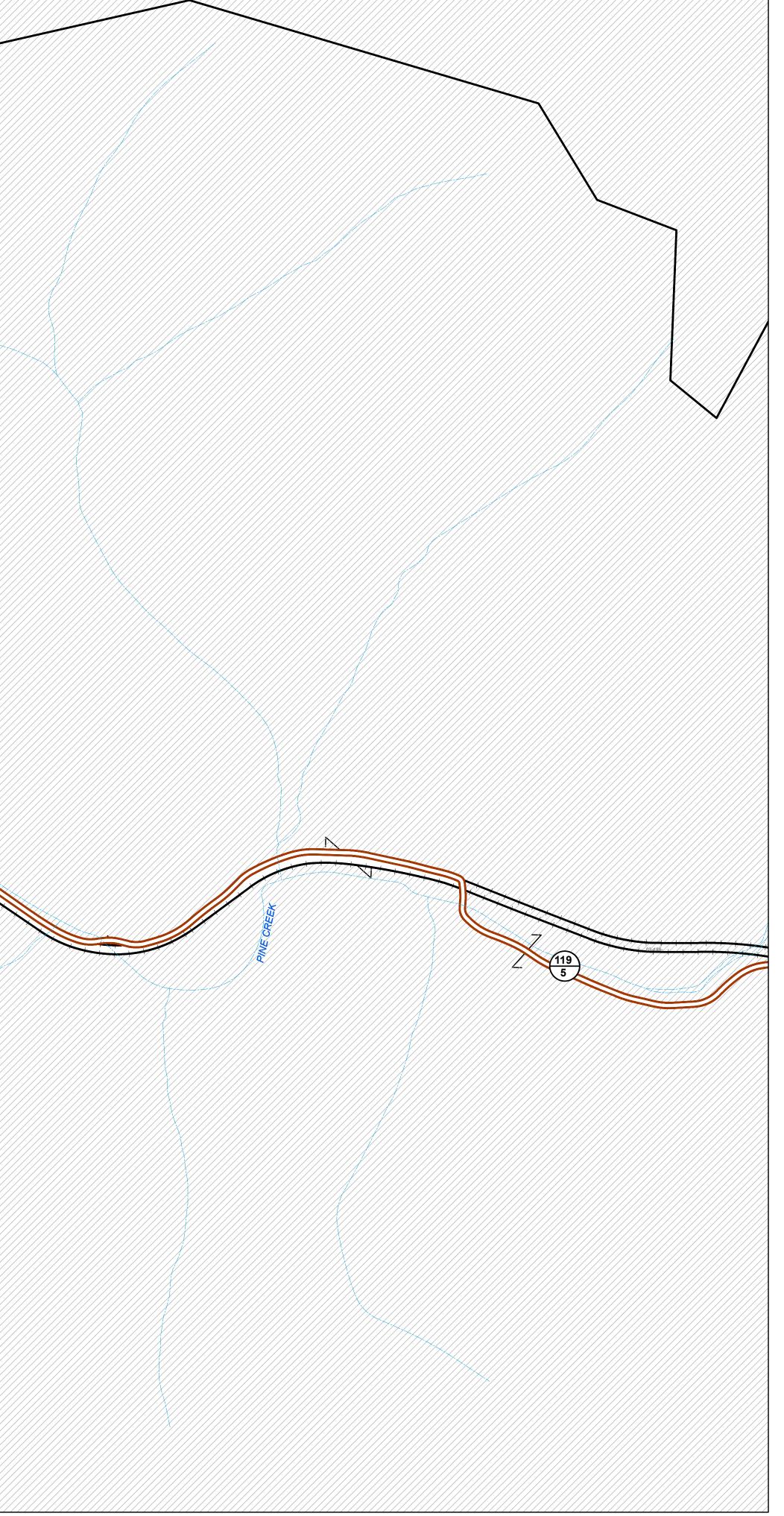


Coordinate System: NAD 1983 StatePlane West Virginia South FIPS 4702 Feet Projection: Lambert Conformal Conic Datum: North American 1983 False Easting: 1,968,500.0000 False Northing: 0.0000 Central Meridian: -81.0000 Standard Parallel 1: 37.4833 Standard Parallel 2: 38.8833 Latitude Of Origin: 37.0000 Units: Foot US


CHESAPEAKE AND OHIO RR

## STATE OF WEST VIRGINIA COUNTY OF LOGAN

Office of Assessor



03-185	03-186	03-187	03-92
03-193	03-194	03-195 03-195	03-196 03-21 03-75 03-83 03-85 03-86 03-84
03-198	03-199	03-200	03-22 03-88 03-39 03-89 03-201 03-30 03-57 03-30



Island Creek Dist

Map: 195 Date, Aerial Photography: 2018 Date, Map: 11/19/2021 Scale: **1 " = 400 '** Date Last Revised: 5/4/2021