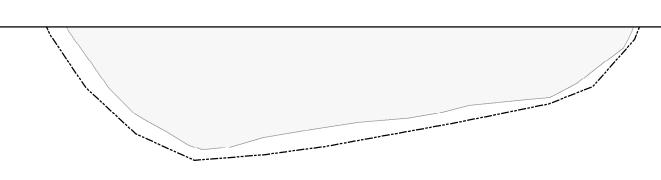
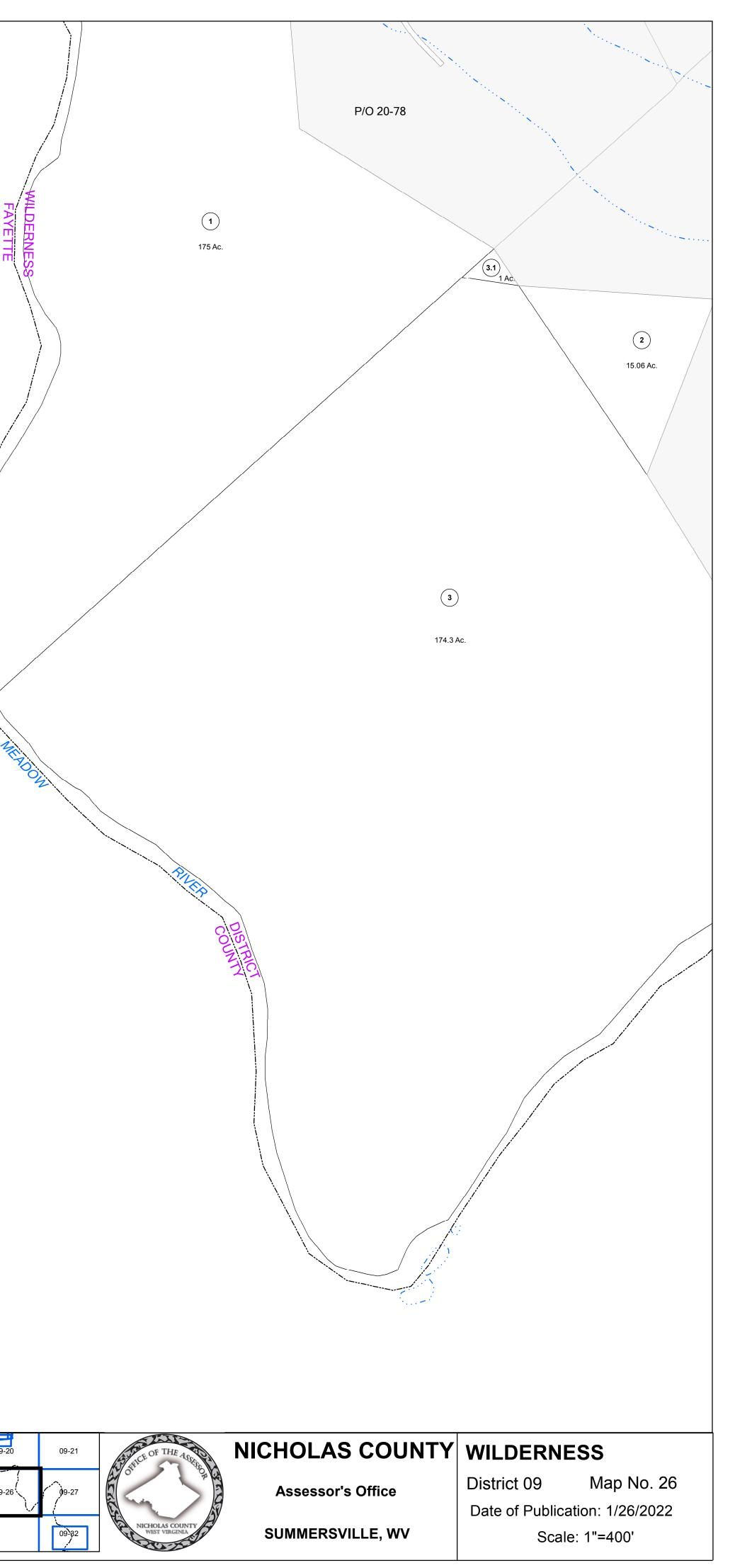
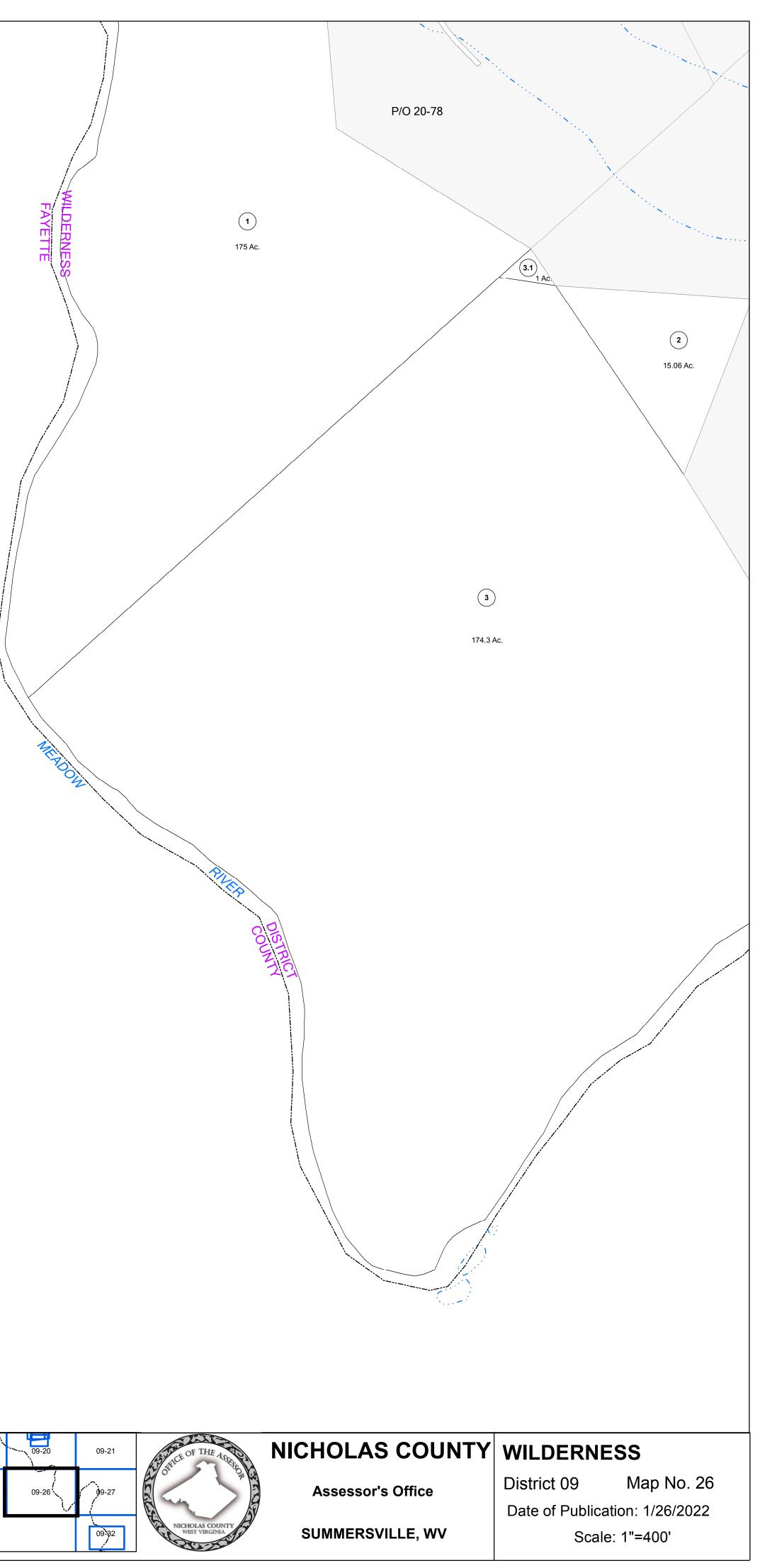
FOR TAX PURPOSES ONLY LANDMARK ge spatial

Ν

	District Boundary Previous Deed Property Road Easement Railroad Right of Way Road Right of Way River	Deed lot Number Parcel or Index Number Unknown Improvement Cemetery Church Educational	(11) 9 2 3 3 3 3 1 1 4	REPRODUCTION O - It is unlawful to cop reproduce this tax m CSR § 189-5-5 (2013 sell copies of tax ma obtained the written p In addition to other p without the written per reproduces, copies, of copying, distribution County Assessor, sh Assessor or Assessor







Restriction	1	10	19	28	
	2	11	20	29	09-19
ODUCTION OF TAX MAPS PROHIBITED Inlawful to copy, photocopy, scan, photograph, or otherwise	3	12	21	30	l l l l l l l l l l l l l l l l l l l
uce this tax map. Pursuant to the provisions of W.Va.	4	13	22	31	
189-5-5 (2013) no person may reproduce, copy, distribute or pies of tax maps prepared by the counties without having first	5	14	23	32	09-26
ed the written permission of the Nicholas County Assessor.	6	15	24	33	
ition to other penalties and civil remedies, any person who, t the written permission of the Nicholas County Assessor,	7	16	25	34	
uces, copies, distributes, or sells or who allows the reproduction, g, distribution or sale of tax maps prepared by the Nicholas	8	17	26	35	
y Assessor, shall be refused permission by the Nicholas County	9	18	27	36	
sor or Assessor's agent to purchase tax maps in the future.					