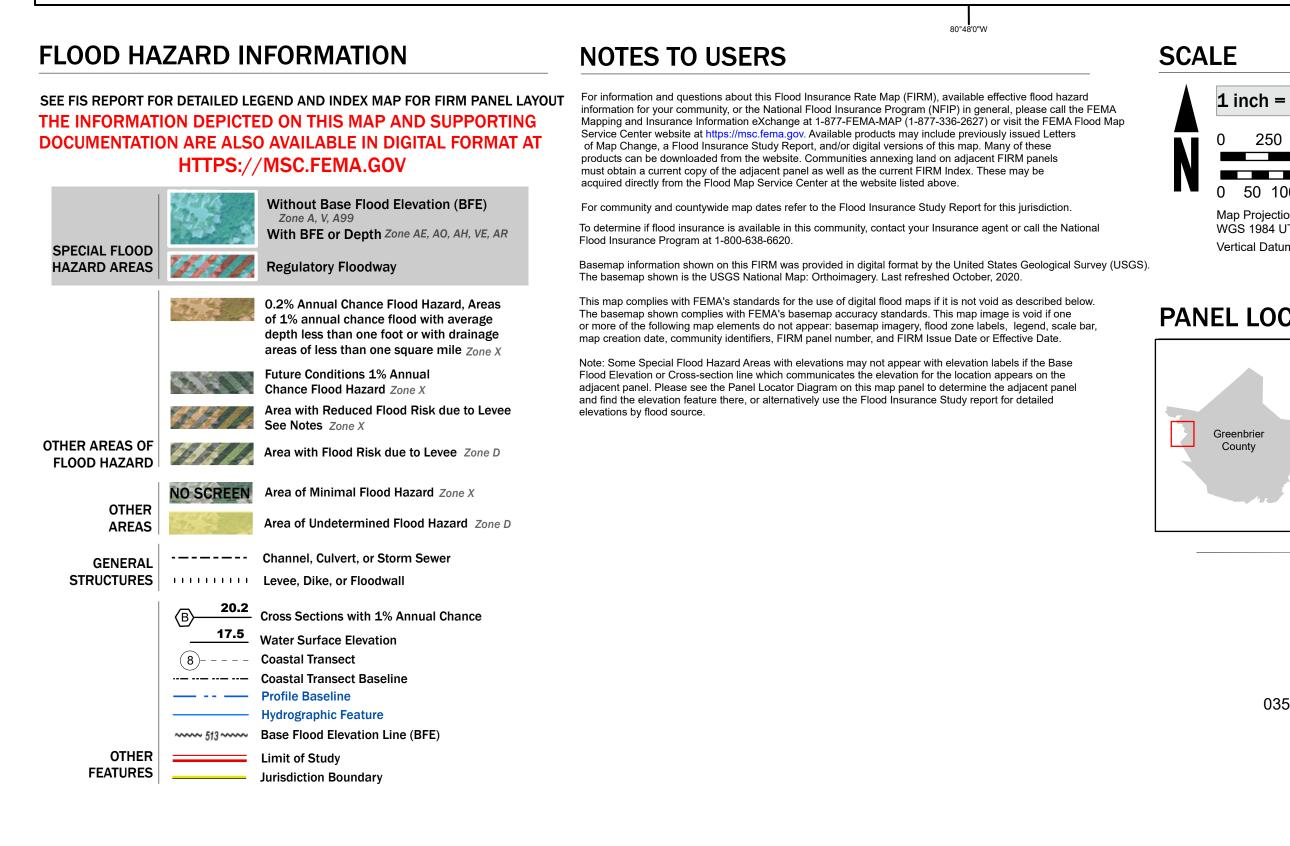
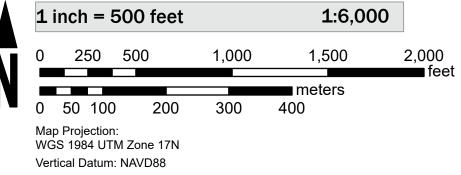
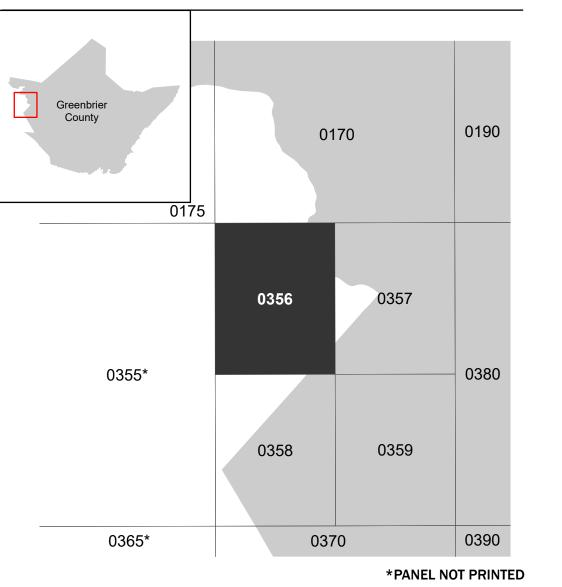


80°48'0"W





PANEL LOCATOR



NATIONAL FLOOD INSURANCE PROGRAM FLOOD INSURANCE RATE MAP

GREENBRIER COUNTY WEST VIRGINIA AND INCORPORATED AREAS

FEMA

National Flood Insurance Program



Panel Contains:

COMMUNITY	NUMBER	PANEL	SUFFIX
GREENBRIER COUNTY UNINCORPORATED ARFAS	540040	0356	F
TOWN OF RAINELLE	540228	0356	F

MAP NUMBER 54025C0356F EFFECTIVE DATE Prelim Issue Date: 09/30/2021