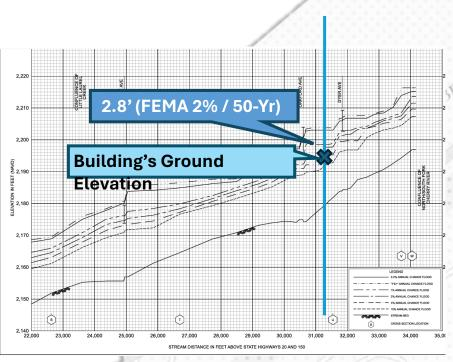





2% Probability of Flood in a year (50-year flood)

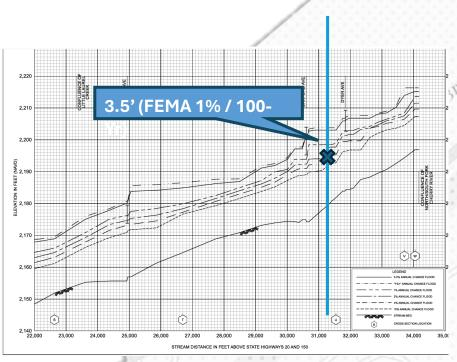


Reamer Rd





1% Probability of Flood in a year (100-year flood)

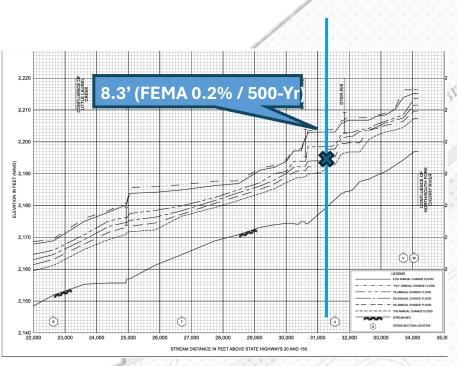


Reamer Rd





0.2% Probability of Flood in a year (500-year flood)

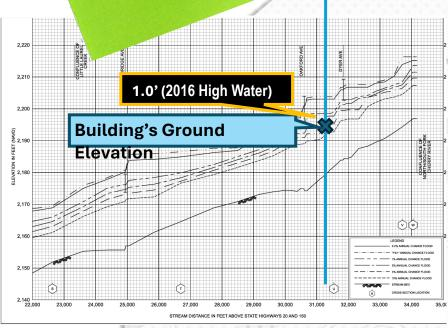






2016 High Watermark







Reamer Rd





8

NA

NA






8

NA

NA

2.8





8

NA

NA

2.8

1.0

3.5

5.5





NA

NA

2.8

1.0

3.5

5.5

9.0





NA

NA

2.8

1.0

3.5

5.5

9.0

8.3