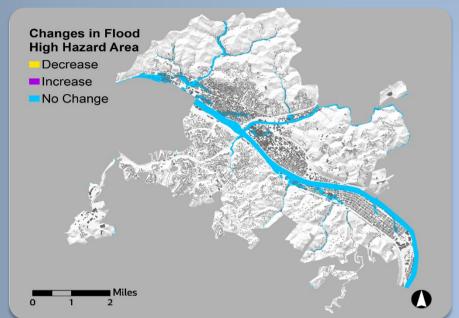


City of Charleston/Kanawha County, WV

KNOW YOUR RISK (The information presented below are estimates as of March 2021. ¹Flood Insurance Rate Map. ²Since 1978.)

* The updated flood high hazard area refers to the preliminary 1%-annual-chance floodplain inside the newly mapped area, and the effective 1%-annual-chance floodplain outside the newly mapped area.





6/15/1983 Initial FIRM¹ date

2/6/2008 Effective FIRM date





291

Flood insurance policies in force

192

Policies in the effective flood high hazard area



Estimated structures in the community

Estimated structures in the updated flood high hazard area*

Estimated structures newly mapped in

structures newly mapped out

+0

Estimated

~YEAR 5

-()



2%

Of the population is within the preliminary flood high hazard area

~YEAR 1



30%

Of households spend 30% or more of their income on housing



Paid claims outside of the effective flood high hazard area²





declarations

KEEPING COMMUNITIES INFORMED: Your Risk MAP Timeline

Flood Risk Review

Meeting

Preliminary Map

Issuance

Community Coordination and Outreach Meeting

YOU ARE HERE

Appeal Period

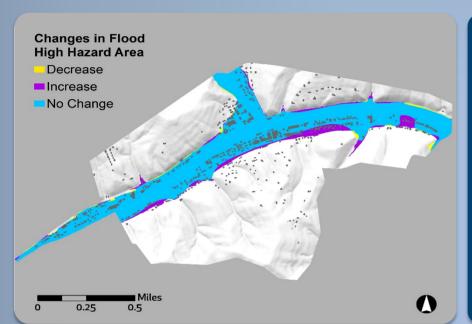
Letter of Final Determination Effective Maps



Town of Clendenin/Kanawha County, WV

KNOW YOUR RISK (The information presented below are estimates as of March 2021. ¹Flood Insurance Rate Map. ² Since 1978.)

* The updated flood high hazard area refers to the preliminary 1%-annual-chance floodplain inside the newly mapped area, and the effective 1%-annual-chance floodplain outside the newly mapped area.





7/16/1984 Initial FIRM¹ date

2/6/2008 Effective FIRM date





50

Flood insurance policies in force

40

Policies in the effective flood high hazard area



550

Estimated structures in the community

370

Estimated structures in the updated flood high hazard area*

newly mapped in

structures newly mapped out

Estimated

Estimated structures

-5



51%

~YEAR 1

Of the population is within the preliminary flood high hazard area

Meeting



28%

Of households spend 30% or more of their income on housing



Paid claims outside of the effective flood high hazard area²



RL properties²



declarations

~YEAR 5

KEEPING COMMUNITIES INFORMED: Your Risk MAP Timeline

Discovery Flood Risk Review

Meeting

Preliminary Map Issuance

Community Coordination and Outreach Meeting

YOU ARE HERE

Appeal Period

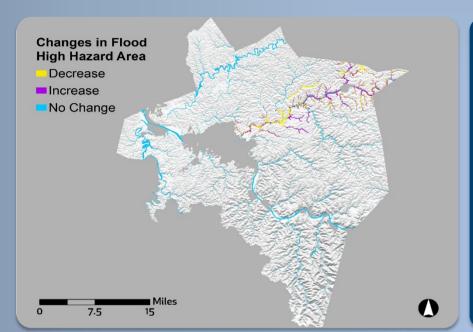
Letter of Final Determination Effective Maps



Unincorporated Areas/Kanawha County, WV

KNOW YOUR RISK (The information presented below are estimates as of March 2021. ¹Flood Insurance Rate Map. ² Since 1978.)

* The updated flood high hazard area refers to the preliminary 1%-annual-chance floodplain inside the newly mapped area, and the effective 1%-annual-chance floodplain outside the newly mapped area.





3/18/1985 Initial FIRM¹ date

2/6/2008 Effective FIRM date





1,282

Flood insurance policies in force

981

Policies in the effective flood high hazard area



Estimated structures in the updated flood high hazard area*

10,050

Estimated structures in

the community

Estimated structures newly mapped in

Estimated structures newly mapped out

+205 -310

~YEAR 5



17%

Of the population is within the preliminary flood high hazard area

Discovery

Meeting

~YEAR 1



Of households spend 30% or more of their income on housing



336

Paid claims outside of the effective flood high hazard area²



RL properties²



declarations

KEEPING COMMUNITIES INFORMED: Your Risk MAP Timeline

Flood Risk Review

Meeting

Preliminary Map Issuance

Community Coordination and Outreach Meeting

YOU ARE HERE

Appeal Period

Letter of Final Determination Effective Maps